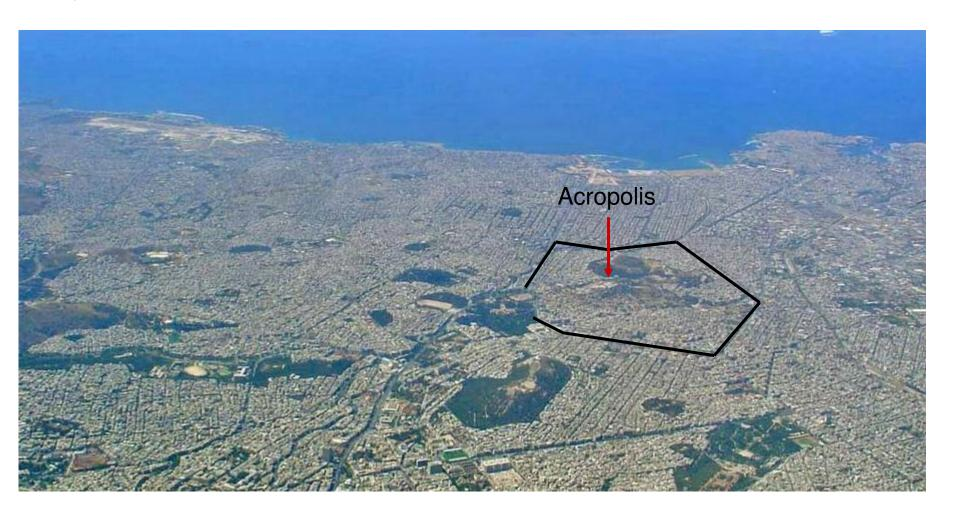
Unified archaeological sites of Athens An integrated approach for historic urban landscape

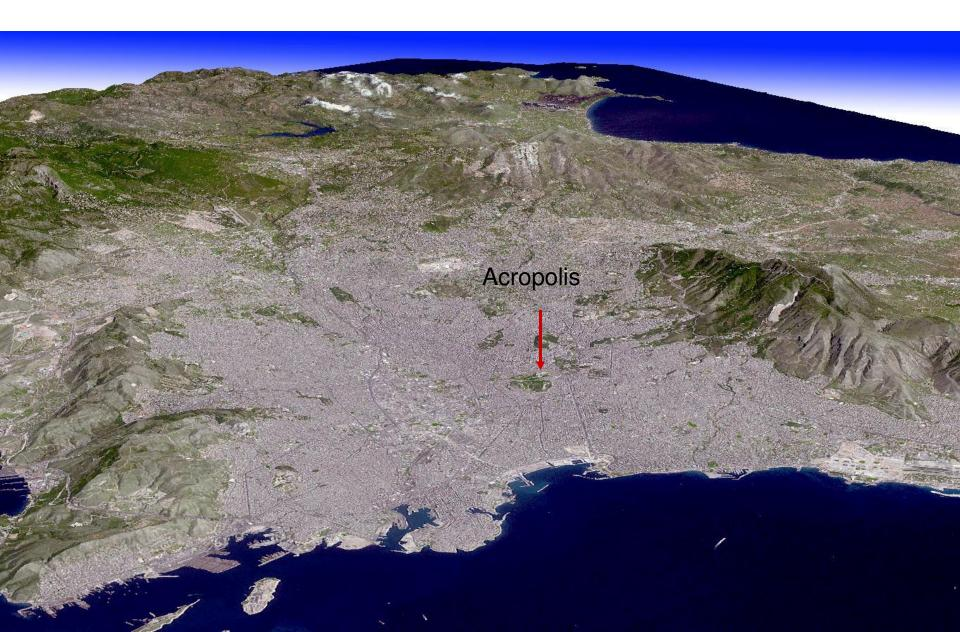
Nicoletta Divari-Valakou Greece

Athens: Aerial view

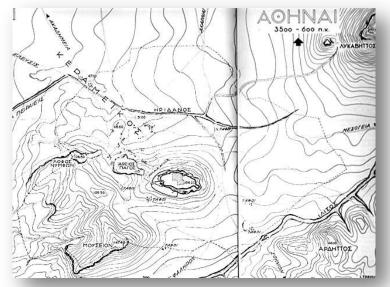
☐ Historic center



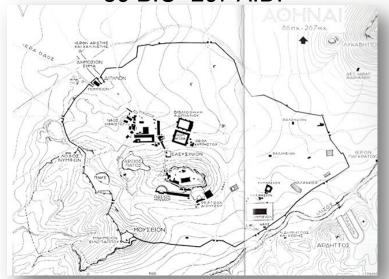
Athens: Satellite view



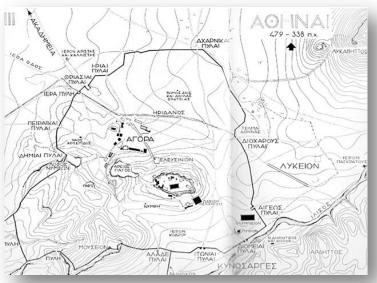
3.500-600 B.C.



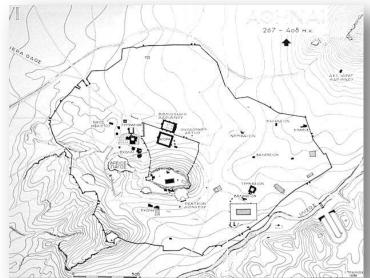
86 B.C- 267 A.D.



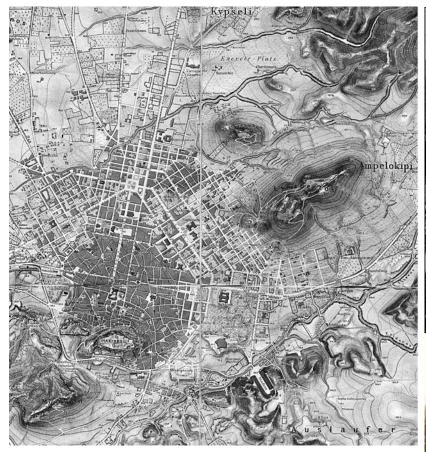
479-338 B.C.



267-408 A.D.







1870 Map of Athens (Kaupert, published in 1881)



Athens: View from Lycabettus hill 1910





Athens: Aerial View 2006

Athens: Historic center



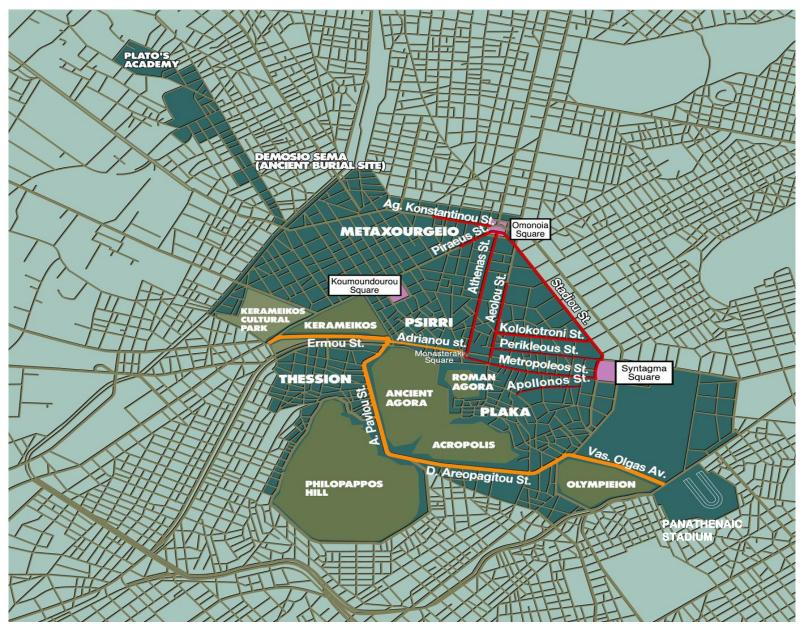
Ancient

Byzantine-Ottoman

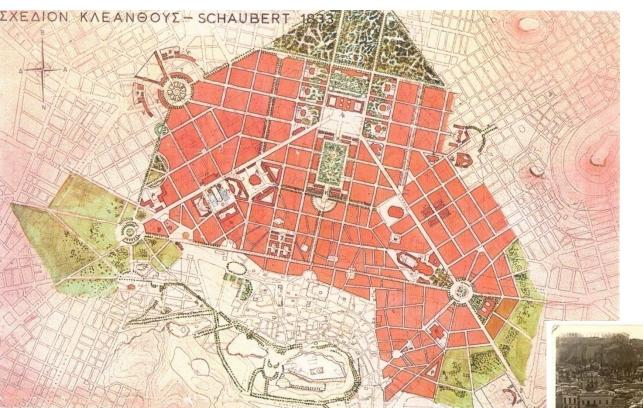
19th century

20th century

Athens: cultural zone



The first city plan of Athens (1833)



Acropolis view from North-West ca. 1860

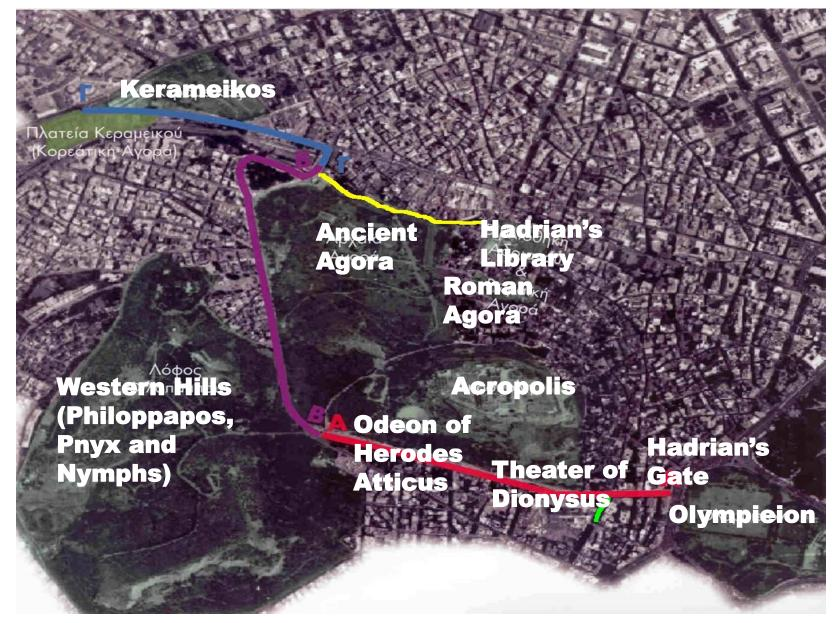
Historical Review: Milestones for the unification of archaeological sites of Athens

1833	Edict designating Athens as capital of Greece/ 1 st city plan of Athens by St. Kleanthis and Ed. Schaubert
1834	New city plan of Athens (Leo von Klenze)
1836	New city plan of Athens (Th. Hansen, Ed. Schaubert) still in force today for the area of Plaka
1910	New city plan of Athens (L. Hoffman)
1918	New city plan of Athens (T. Manson)
1946	Study/Proposal for the creation of an archaeological park (Plan for the Reorganisation of the Capital, by K. Biris)
1985	City-Planning Programme for Athens :the first official involvement on the part of the State
1988	Assignment of the study
1993	Foundation of the Office for the Unification of Archaeological Sites of Athens
1997	Foundation of "Unification of the Archaeological Sites of Athens S.A."

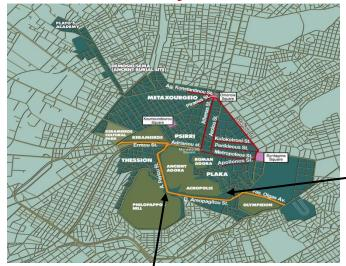
Objectives of the unification project

- Creation of a zone in which the natural continuity of the various archaeological sites and monuments will be reestablished
- Restoration, conservation and enhancement of the sites and monuments
- Re-organization of the areas in their immediate surroundings
- Improvement of places of special interest in some areas in the wider vicinity.
- Bring the citizen or the visitor into contact with the city's cultural heritage
- Improvement of underprivileged neighbourhoods
- Resolution of the intensification of land-use in the central areas
- Avoidance of further traffic overloading,

Unified major archaeological sites



Pathways: D. Aeropagitou str.



Before




After



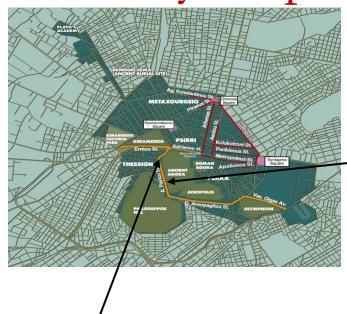
Before



After



Pathways: Ap. Pavlou str.



Before



After



Before

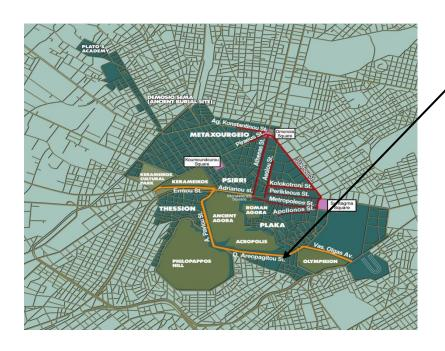


After



Pathways: Makrygianni str.

Before



After






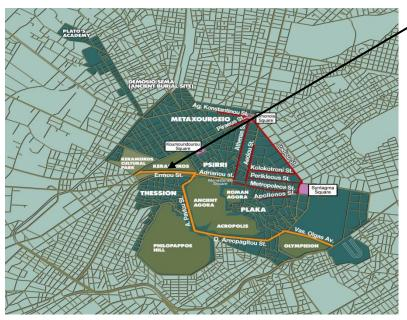
Pathways: Ermou str.



Before

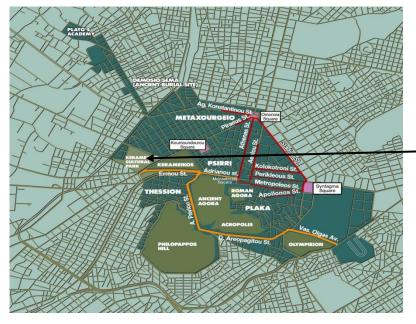
After





Upgrading of deprived neighborhoods

Kerameikos area (former Korean Agora)





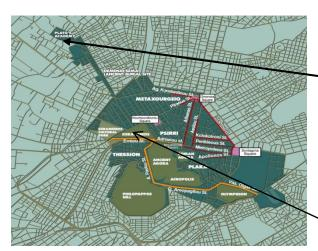



Before



After

Academy of Plato









KEPAMEIKO

DIRECTION

On derive create delivers are required try, agentic trapently, of their trip of agentic trapently, and considered to the part or top the Allery, and Antiferror, trip or try, and antiferror, and try expression relative to the considered trapently of the transferror transfers the antiferror transfers the Allery transfers to the Allery transfe

This may alwass the course of the present read of the Chromiston Stems (Public Chrometry) and state loader the trip of the Chromiston stems and the charge of the Academic through the Opplication is not of the neight page of the Academic through the Chromiston is a second of the charge page of the Academic through the Chromiston Stems of the



AMHI NOIIONHA

дом СПОТО ТОМА.

Дом СПОТО ТОМА

от в приможения приможения приможения приможения образовательной портовые приможения пр

the entit $k_{\rm e}^{\rm i}$, on, opini, partneredirespec too. See mains, norther topini. The anomalised disjust (virtue) fieldage (virtue) fieldage (virtue) fieldage (virtue) fieldage (virtue) fieldage on moderate order fieldateneropous fieldage instead (virtue) fieldage (virtue) virtue) vi

EMOSION SEMA (PUBLIC CEMETERY)

The arthreshight into of the Renneshins is linked to the archaeological part of the filters of pills is between pills is pills of the pill

the Dromos and numerous -mainly past 5th c. B.C. gross along its idea, parts or common gross (polymedics) of the fallen in the Religionellian was religionally for the plant of the plant at 15 Salarimos Street. They contained the cromoscovered for the large number of dead that were help in depolations, lang with crannial common of a large number of dead that were help in depolations, lang with crannial or A second read ran purallel to the ceremonals way of the Demosins Sense, to accommodate the usual flow of carriages travelling between the City and the Asademy Parts of this much



Inhapiror, 35: Rahatridges resolves too Federmoverpoo Pohlapoo (Soo et. 1X) maph top supin olds too Anguston Zigertor, 35 Salatinoo str. Pulpondria (mass hursals) of the faller to the Pelaponesian Vear (Sol e. B.C.). Along the main roo of the Cemocian Seas.



Μουσίας 46-68 Τρήμα της ομοξετής πόσο του Δεγμοσίου Σέρουσες με το συσέγμησε της και τοφικές περβολος το τόφους του μυμφέρεται της και τοφικές περβολος (40 cm. κ.) μυμφέρεται μυτιματία Αυτονίας και Αργάδου (40 cm.) Ελεμβάτων το Επικό (40 cm.) Το Επικό (40 cm.) Επικό (40 cm.) Επικό (40 cm.)



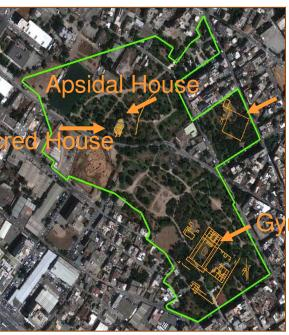
Pliotatio Assobrgatio (Thérturece: Tarigus tree manifelatories described and antirere depiase madrinte office, sont qui par con manifelatories produces de la companyation une principal suse oficial Productionarios and Sequence of Academia Platencie: A segment of the correspondence of Academia Platencies and Academia P



Boockessiv Så san Kpartiskou Evernypoige entrologilen pregpalaie vog compressine tou phropie am maleranni Aurenig (dec in n.X.). Se Vasiliano and Kranjskou str.: I near-their functional belonging to that family of the oration and politician kyronige

Academy of Plato





Peristyle Building

mnasium





Inscription designating the boundary of the area of Akademia (500 B.C.):




Peristyle Building

ΗΟΡΟΣ ΤΕΣ ΗΕΚΑΔΕΜΕΙΑΣ

Gymnasium

Open –air sites/Access points

Metropolitan Railway Athens



Syntagma Station/ Amalias str.



Monastiraki station



Elaionas station

Information Facilities



Information Kiosk - D. Aeropagitou pedestrian way



Exhibition shelter- South Acropolis Slope




New Acropolis Museum



Signposting- Ancient road of Koile

Recreation





Ermou str.



Kerameikos cultural park



Dionysiou Aeropagitou str.

Areos str.


Areas of commercial use



Adrianou str.



Aiolou str.



Aiolou str. (ancient road leading to Acharnae)

Cultural activities



Pnyx

Cultural Activities





Odeion of Herodes Atticus

Restoration and enhancement works




Acropolis Monuments



Theatre of Dionysos and the Acropolis Museum



The Propylaia on the Acropolis



The Library of Hadrian

The Archaeological Park today



Thank you!